

# Pharmaceutical Needs Assessment: Poole North Primary Care Network Profile September 2022



## Introduction

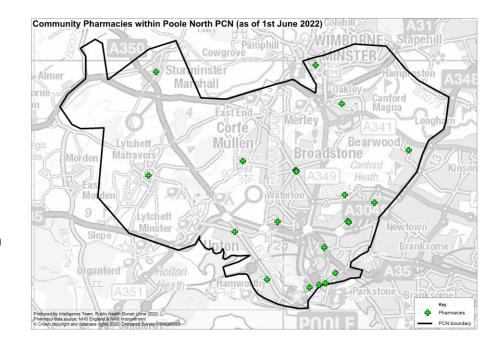


Poole North PCN has no gaps and is predominately in BCP Council but some is within Dorset Council. It is largely urban with a higher proportion of older people compared to the national average. The PCN has lower levels of deprivation compared to both local and national levels. There is significant planned development for this PCN. Housing growth will particularly be seen in Poole Town and Hamworthy to the south of the PCN and Wimborne, Merley and Bearwood to the North East (provided these developments are completed).

An analysis of health and the wider determinants of health highlights poor outcomes for coronary heart disease, heart failure, atrial fibrillation, stroke, hypertension, asthma, emergency hospital admissions for heart attacks, hip fractures, hospital stays for self-harm and self-reported limiting long-term illness.

There are currently 22 pharmacies within the PCN as of June 2022. The following headings have been used to describe the PCN in more detail:

- Number of pharmacies, openings hours & services
- Demographics
- Housing
- Deprivation
- Health and Wider Determinants



Warning: The geographies within this PCN area can be in the catchment of multiple PCN boundaries. Therefore the information contained within these profiles should not be aggregated or compared with other profiles as this could lead to misleading interpretations.

## Number of Pharmacies



There are currently 22 pharmacies in Poole North as of June 2022. Of these, 16 pharmacies are owned by national pharmacy chains:

- 6 by Boots Pharmacy
- 6 by Rowlands Pharmacy
- 1 by Lloyds Pharmacy
- 1 by Tesco Pharmacy
- 1 by Asda Pharmacy
- 1 by Avicenna Pharmacy

Six pharmacies are owned by other providers. There are three 100-hour pharmacies in Poole North as of June 2022:

- Tesco Pharmacy, Yarrow Road
- Asda Pharmacy, West Quay Road
- Canford Pharmacy, Mitchell Road

There are nineteen 40-hour pharmacies. All 22 pharmacies are Community Pharmacist Consultation Service (CPCS) accredited, providing a total of 898 CPCS consultations in the first 9 months of 2021/22. In addition, all pharmacies have access to the Electronic Prescription Service (EPS).



## Number of Pharmacies



There is one distance-selling pharmacy (AutoMeds Pharmacy on Ringwood Road), no pharmacies with local pharmaceutical services contracts and there are no dispensing appliance contractors as of June 2022.

Since the last PNA was published, one pharmacy has closed (Rowlands Pharmacy on High Street) and no new pharmacies have opened in Poole North.

The number of items dispensed decreased by 1.4% between 2018/19 and 2020/21.

The number of items dispensed per head in 2020/21 was higher than the South West and England averages. The number of pharmacies per 100,000 population in 2020/21 in Poole North was also higher than the South West and England averages (see next table).



## Number of Pharmacies



Year	GP patients	Number of pharmacies	Pharmacies per 100,000 patients	Number of items dispensed	Items dispensed per patient	
2018/19	-	23	-	2,285,129	-	
2019/20	53,710	23	42.8	2,353,659	43.8	
2020/21	53,858	22	40.8	2,252,701	41.8	
2021/22 (9 months)	54,402	22	40.4	1,666,860	-	
South West 2020/21	5,917,594	1,065	18.0	95,447,553	16.1	
England 2020/21	60,650,740	11,748	19.4	1,016,769,042	16.8	

#### Notes:

- 1. The column GP patients is based on estimates of number of patients registered with a GP in this locality. The estimates for each financial year are taken in March. For example, for the number of patients registered with a GP in March 2021 is taken as the population estimate for financial year 2020/2021. The figures for the South West and England can be found at:
- 2. Estimates of number of patients registered at a GP within the PCN were not available for 2018/19 at the time of writing
- 3. Number of pharmacies in England and South West England in 2020/21 are taken from Supporting Tables from NHSBSA found at: <a href="https://www.nhsbsa.nhs.uk/statistical-collections/general-pharmaceutical-services-england/general-pharmaceutical-services-england/general-pharmaceutical-services-england-201516-202021">https://www.nhsbsa.nhs.uk/statistical-collections/general-pharmaceutical-services-england/general-pharmaceutical-services-england/general-pharmaceutical-services-england-201516-202021</a>
- 4. All pharmacy numbers include both community pharmacies and DACs



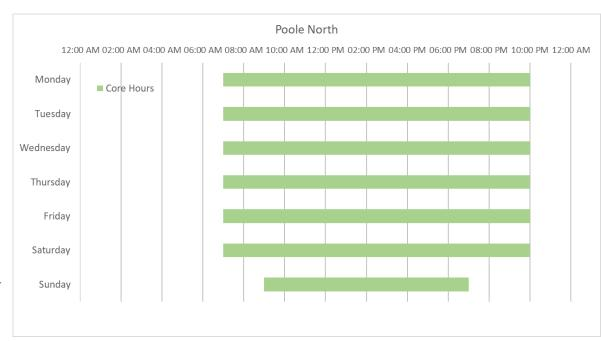
# Pharmacy Opening Times



# Access to the essential services (core plus supplementary opening hours)

- 3 pharmacies are open 7 days a week
- 15 pharmacies are open on Monday to Saturday only
- 4 pharmacies are open Monday to Friday only
- 1 pharmacy is open before 8 a.m. every day from Monday to Saturday
- 4 pharmacies are open until after 6.30
   p.m. from Monday to Friday

The following chart shows the earliest opening hours and the latest closing hours for the Poole North area. All opening periods are covered by core hours.





## Access to Services



#### **Access to Medicines Use Review (MUR)**

Based on data for the first 9 months of the 2021/22 financial year, 0 MURs were carried out in Poole North as the service has been decommissioned. This is compared to 1,842 MURs in 2020/21 and 7,330 MURs in 2018/19.

#### **Access to New Medicines Service (NMS)**

There are 22 pharmacies in Poole North that had NMS accreditation as of May 2022. Over the first 9-month period of 2021/22, 2,711 NMSs were undertaken. This is compared to the whole of 2020/21 where a total of 1,856 NMSs were undertaken.

# Access to the 'on demand availability of specialist medicines' enhanced service

As of May 2022, no pharmacies in Poole North provided the specialist medicines advanced service.

#### Access to dispensing of appliances

Data for this were unavailable at the time of writing.

#### Influenza vaccination advanced service

20 pharmacies in Poole North delivered the influenza vaccination advanced service as of May 2022. A total of 14,135 vaccinations were given according to the NHSBSA's Advanced Flu Vaccination Service report dataset during the 2021/22 flu season in Poole North locality pharmacies matched with the Dorset STP influenza report pharmacies.

#### Stoma appliance customisation advanced service

Seven pharmacies in Poole North provided stoma customisation as of May 2022, with a total of 14 stoma customisations in the first 9 months of 2021/22. In comparison, in 2018/19 a total of 46 stoma customisations were performed.



### Access to Services



#### Appliance use review (AUR) advanced service

There is one pharmacy in Poole North that provides this service (Rowlands Pharmacy on Wimborne Road); however, in the first 9 months of 2021/22, there were 0 AURs. This compares to 12 AURs in 2020/21 and to 6 AURs in 2018/19.

#### Other services (as of May 2022)

- 1 pharmacy provided the Hepatitis-C Antibody Testing Service
  - Canford Heath Pharmacy, Mitchell Road
- 9 pharmacies provided the Hypertension Case-Finding Service
- 16 pharmacies delivered the Urgent Repeat Medicines Service
- 4 pharmacies provided the Stop Smoking Service
  - Automeds Pharmacy, Ringwood Road
  - Rowlands Pharmacy, Sopwith Crescent
  - Lytchett Pharmacy, High Street, Poole
  - Wellbeing Pharmacy, High Street, Wimborne

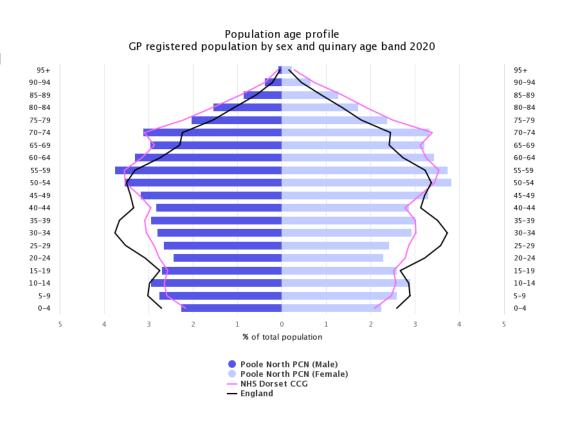


# Demographics



The population age profile shows that there are approximately 53,800 people registered at GP practices in the Poole North PCN (26,400 males and 27,400 females).

Compared to the Dorset ICS and national averages, Poole North has a higher proportion of people aged under 18 and a lower proportion of people aged 65 & over.



Source: National General Practice Profiles 2020



# **Demographics**

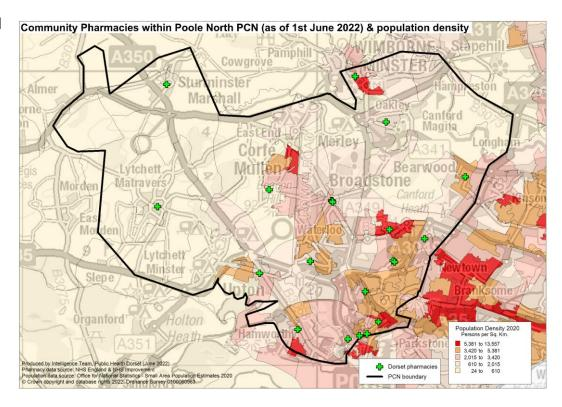


The area covered by the PCN is largely rural with the highest population density around Canford Heath, Corfe Mullen and Hamworthy.

Over the next 3 years from 2022-25 projections suggest the population of the BCP area overall will increase by 2.5 thousand (0.6%).

This growth is driven by increases in the population aged over 65, with the number of children and young people (aged 0-16) projected to decrease.

The number of over 65s is projected to increase by almost 3.8 thousand (4%) to 2025, compared to a small decrease of around 1.5 thousand of children and young people. The working age population is forecast to remain roughly unchanged. By 2025 those aged 65+ will account for 23% of the overall population.





# Housing



To understand any increases in demand for services based on planned housing developments, planning applications with consent to build to 2025 in BCP and 2026 in Dorset have been analysed. Postcodes (or the nearest existing postcode to the development site) have been matched to PCN networks.

This gives a realistic picture of housing growth within the PCN. There are significant housing developments within this PCN with the net level of development anticipated to be approximately 5,113 dwellings. This is approximately 27% of the total housing development for BCP and Dorset.

The main areas of proposed development in the PCN are in Poole Town (1,223) and Hamworthy (587), Wimborne Minster (1,129), Merley and Bearwood (636).

Notable developments in other areas of Poole North PCN include Lytchett Matravers, Corfe Mullen, Creekmoor and Parkstone.



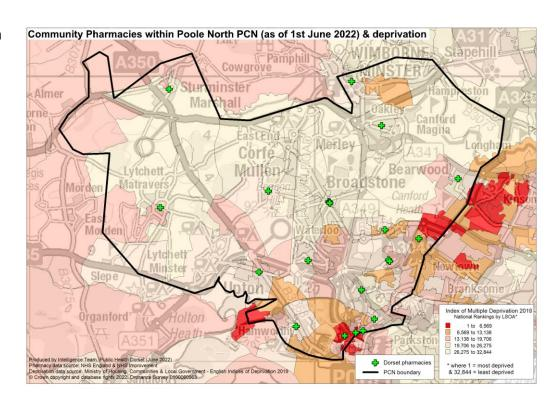
# Deprivation



Poole North PCN has lower levels of deprivation with an average IMD 2019 Score of 14.4.

The highest levels of deprivation in Poole North PCN are found around Turlin Moor, Poole Town and Alderney.

Five lower super output areas (LSOAs) are amongst the 20% most deprived in England. A further 14 LSOAs are amongst the worst 40% deprived.

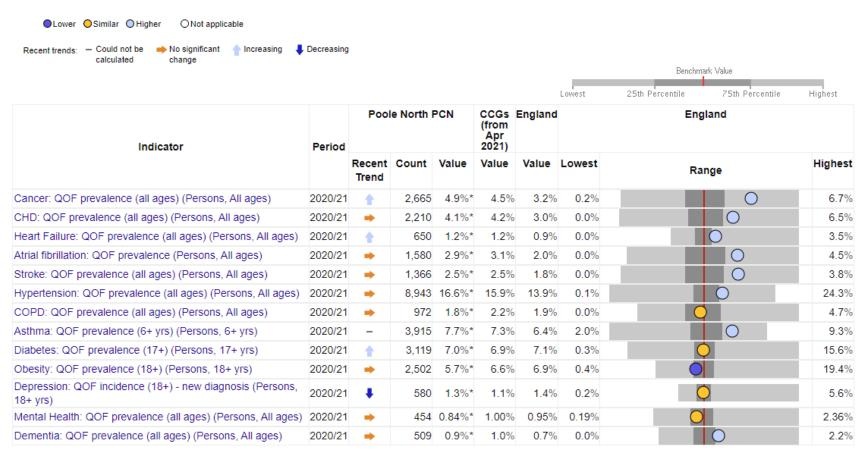




## Health and Wider Determinants



To understand the health needs and wider determinants of health in the PCN, the spine chart below visualises the data on a table of indicators and for each one it highlights whether the value is lower or higher benchmarked to national rates. The grey bar shows the range between the lowest or highest areas in England.





## Health and Wider Determinants





Source: National General Practice Profiles, accessed 2022



# Health and Wider Determinants



Local Health provides evidence of inequalities within local areas aggregated to represent Poole North PCN. The spine chart below visualises the data and for each indicator it highlights whether the value is significantly different to national rates using a 95% confidence interval.

<ul> <li>Significantly better / England</li> <li>Not significantly different</li> </ul>	Significantly w	Significantly worse / England			
Indicators	Selection Value	England Value	England Worst	Spine chart	England Best
Income deprivation, English Indices of Deprivation, 2019 (%)	10.1	12.9	48.8	<b> </b>	0.9
Child Poverty, English Indices of Deprivation, 2019 (%)	14.2	17.1	64.7	<b>(a)</b>	0.9
Older People in Deprivation, English Indices of Deprivation, 2019 (%)	10.7	14.2	76.0	<b>•</b>	2.0
Older people living alone (%)	29.8	31.5	87.2		14.4
Overcrowded houses, 2011 (%)	5.3	8.7	60.9		0.6
Emergency hospital admissions for all causes (SAR)	107.3	100.0	215.5	•	33.6
Emergency hospital admissions for coronary heart disease (SAR)	122.4	100.0	506.7	•	22.4
Emergency hospital admissions for stroke (SAR)	112.6	100.0	252.7	•	28.9
Emergency hospital admissions for Myocardial Infarction (heart attack) (SAR)	112.0	100.0	347.2	•	15.3
Emergency hospital admissions for Chronic Obstructive Pulmonary Disease (COPD) (SAR)	84.7	100.0	530.7		9.3
Emergency hospital admissions for hip fracture in 65+ (SAR)	108.6	100.0	552.7	•	0.0
Hospital stays for self harm (SAR)	154.7	100.0	510.2	•	9.0
Hospital stays for alcohol related harm (Narrow definition) (SAR)	91.8	100.0	463.3	•	33.9
Hospital stays for alcohol related harm (Broad definition) (SAR)	95.6	100.0	393.0		34.4
Limiting long-term illness or disability (%)	18.9	17.6	38.9	•	3.6
Deaths from all causes, all ages (Standardised mortality ratio (SMR))	93.3	100.0	234.0		38.7
Deaths from all causes, under 75 years (Standardised mortality ratio (SMR))	86.0	100.0	303.7		25.1
Deaths from all cancer, all ages (Standardised mortality ratio (SMR))	97.3	100.0	200.8		37.9
Deaths from all cancer, under 75 years (Standardised mortality ratio (SMR))	95.8	100.0	221.8	<u></u>	33.4
Deaths from circulatory disease, all ages (Standardised mortality ratio (SMR))	91.6	100.0	247.4		33.2
Deaths from circulatory disease, under 75 years (Standardised mortality ratio (SMR))	78.4	100.0	364.2		9.1
Deaths from coronary heart disease, all ages (Standardised mortality ratio (SMR))	92.4	100.0	314.2		21.2
Deaths from stroke, all ages (Standardised mortality ratio (SMR))	93.8	100.0	404.9	<u></u>	0.0
Deaths from respiratory diseases, all ages (Standardised mortality ratio (SMR))	84.8	100.0	313.4		0.0
Deaths from causes considered preventable, under 75 years, SMR (Standardised mortality ratio (SMR))	79.5	100.0	374.6		16.2

